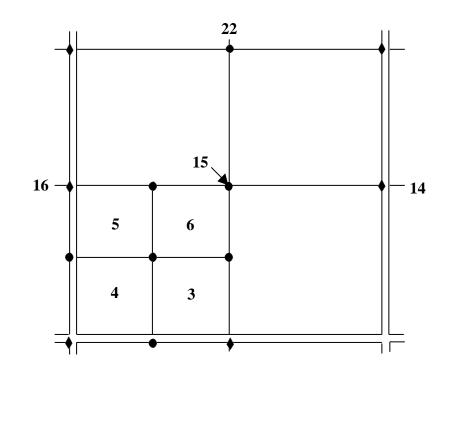
Policy and Procedure: Monumentation Requirements for Establishing Legal Subdivisions

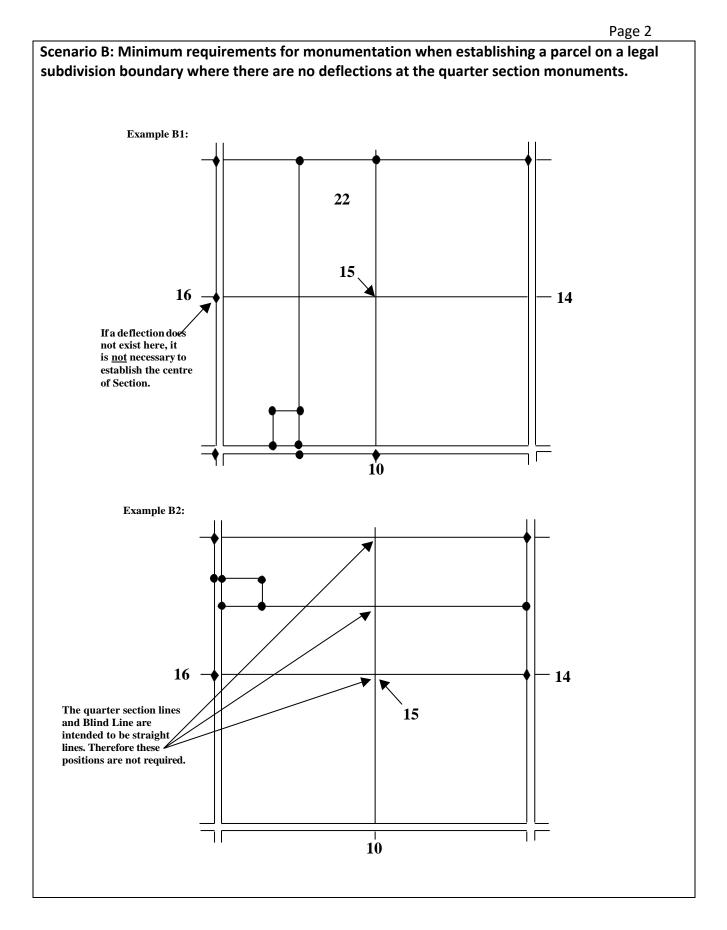
Number: GO-05/005		Page 1 of 4
Owner	Manual	Last Revision
Ministry of Justice - Controller of Surveys	Surveys	
Policy Name	Effective Date	Revised Date
Monumentation Requirements for Establishing Legal Subdivisions	May 25, 2005	

Policy Statement:

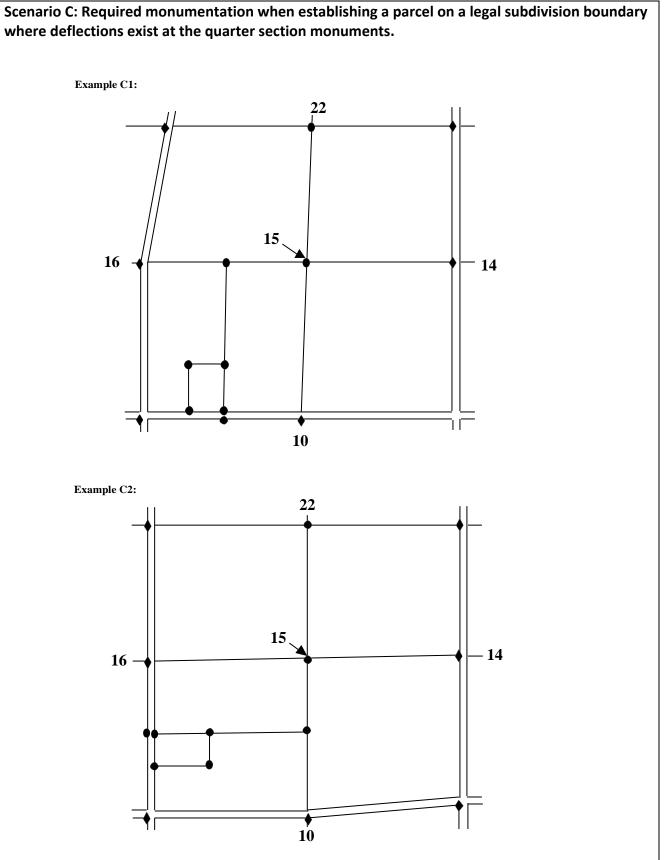
All corners that are required, as part of the survey process for establishing legal subdivisions or establishing a parcel on a boundary of a legal subdivision must be marked with standard monuments. In situations where a monument cannot be established, a statement must be included on the plan indicating the reason why. (See Scenarios A, B and C)

Scenario A: Required monumentation when establishing legal subdivision boundaries









saskatchewan.ca

Saskatchewan 焰

Purpose:

The procedures for determining the boundaries of a legal subdivision (LS) have been a commonly accepted survey practice in the past. First, the section is divided into quarter sections and then the quarter sections are divided into legal subdivisions, which are actually quarters of quarter sections. There has been inconsistency with regard to the monumentation that is required when a LS boundary is surveyed to determine the actual LS or when a parcel is surveyed that has a boundary along a LS boundary.

This policy has been developed in consultation with the Saskatchewan Land Surveyors Association Practice Committee, Controller of Surveys and ISC Surveys and Mapping.

This policy provides land surveyors with common requirements for monumentation.

Approved By: Controller of Surveys

Date: May 25, 2005

